

PUBLIC NOTICE

US Army Corps of Engineers New York District Jacob K. Javits Federal Building New York, N.Y. 10278-0090 ATTN: Regulatory Branch

In replying refer to:

Public Notice Number: NAN-2023-00981-ENE Issue Date:
Expiration Date:

To Whom It May Concern:

The New York District, Corps of Engineers has received an application for a Department of the Army permit pursuant to Section 10 of the Rivers and Harbors Act of 1899 (33 U.S.C. 403) and Section 404 of the Clean Water Act (33 U.S.C. 1344).

APPLICANT: Town of Hempstead

Attn: Timothy D'Esposito

40 Hanse Avenue Freeport NY, 11520

ACTIVITY: Ten-Year Maintenance Dredging with Upland Disposal

WATERWAY: Scow Creek

LOCATION: Town of Hempstead, Nassau County, New York.

A detailed description and plans of the applicant's activity are enclosed to assist in your review.

The decision whether to issue a permit will be based on an evaluation of the probable impact including cumulative impacts of the proposed activity on the public interest. That decision will reflect the national concern for both protection and utilization of important resources. The benefit which reasonably may be expected to accrue from the proposal must be balanced against its reasonably foreseeable detriments. All factors which may be relevant to the proposal will be considered including the cumulative effects thereof; among those are conservation, economics, aesthetics, general environmental concerns, wetlands, historic properties, fish and wildlife values, flood hazards, floodplain values, land use, navigation, shoreline erosion and accretion, recreation, water supply and conservation, water quality, energy needs, safety, food and fiber production, mineral needs, considerations of property ownership and, in general, the needs and welfare of the people.

The Corps of Engineers is soliciting comments from the public; Federal, state, and local agencies and officials; Indian Tribes; and other interested parties in order to consider and evaluate the impacts of this proposed activity. Any comments received will be considered by the Corps of Engineers to determine whether to issue, modify, condition or deny a permit for this proposal. To make this decision, comments are used to assess impacts on endangered species, historic properties, water quality, general environmental effects, and the other public interest factors listed above. Comments are used in preparation of an Environmental Assessment and/or an Environmental Impact Statement pursuant to the National Environmental Policy Act. Comments are also used to determine the need for a public hearing and to determine the overall public interest of the proposed activity.

ALL COMMENTS REGARDING THE PERMIT APPLICATION MUST BE PREPARED IN WRITING AND MAILED TO REACH THIS OFFICE BEFORE THE EXPIRATION DATE OF THIS NOTICE, otherwise, it will be presumed that there are no objections to the activity.

Comments submitted in response to this notice will be fully considered during the public interest

CENAN-OP-RE PUBLIC NOTICE NO. NAN-2023-00981

review for this permit application. Comments provided will become part of the public record for this permit application. All written comments, including contact information, will be made a part of the administrative record, available to the public under the Freedom of Information Act. The Administrative Record, or portions thereof, may also be posted on a Corps of Engineers internet web site. Due to resource limitations, this office will normally not acknowledge the receipt of comments or respond to individual letters of comment.

Any person may request, in writing, before this public notice expires, that a public hearing be held to collect information necessary to consider this application. Requests for public hearings shall state, with particularity, the reasons why a public hearing should be held. It should be noted that information submitted by mail is considered just as carefully in the permit decision process and bears the same weight as that furnished at a public hearing.

Our preliminary determination is that the activity for which authorization is sought herein is not likely to affect any Federally endangered or threatened species or their critical habitat. However, pursuant to Section 7 of the Endangered Species Act (16 U.S.C. 1531), the District Engineer is consulting with the appropriate Federal agency to determine the presence of and potential impacts to listed species in the project area or their critical habitat.

The Magnuson-Stevens Fishery Conservation and Management Act, as amended by the Sustainable Fisheries Act (Public Law 104-267), requires all Federal agencies to consult with the National Oceanic and Atmospheric Administration Fisheries Service (NOAA/FS) on all actions, or proposed actions, permitted, funded, or undertaken by the agency, that may adversely affect Essential Fish Habitat (EFH). The proposed work, fully described in the attached work description, could cause the disruption of habitat for various lifestages of some EFH-designated species as a result of a temporary increase in turbidity during construction. However, the New York District has made the preliminary determination that the site-specific adverse effects are not likely to be substantial because it is expected that fish populations would avoid the small area of disturbance. Further consultation with NOAA/FS regarding EFH impacts and conservation recommendations being conducted and will be concluded prior to the final decision.

Based upon a review of the latest published version of the National Register of Historic Places, there are no known sites eligible for, or included in, the Register within the permit area. Presently unknown archeological, scientific, prehistorical, or historical data may be lost by work accomplished under the required permit.

Reviews of activities pursuant to Section 404 of the Clean Water Act will include application of the guidelines promulgated by the Administrator, U.S. Environmental Protection Agency, under authority of Section 404 (b) of the Clean Water Act and the applicant will obtain a water quality certificate or waiver from the appropriate state agency in accordance with Section 401 of the Clean Water Act prior to a permit decision. This public notice serves as notification to the Administrator of the Environmental Protection Agency (EPA) pursuant to section 401(a)(2) of the Clean Water Act. If EPA determines that the proposed discharge may affect the quality of the waters of any state other than New York, it will so notify such other state, the district engineer, and the applicant. If such notice or a request for supplemental information is not received within 30 days of issuance of this public notice, the district engineer will assume EPA has made a negative determination with respect to section 401(a)(2).

Pursuant to Section 307 (c) of the Coastal Zone Management Act of 1972 as amended [16 U.S.C. 1456 (c)], for activities under consideration that are located within the coastal zone of a state which has a federally approved coastal zone management program, the applicant has certified in the permit application that the activity complies with, and will be conducted in a manner that is consistent

CENAN-OP-RE PUBLIC NOTICE NO. NAN-2023-00981

with, the approved state coastal zone management program. By this public notice, we are requesting the state's concurrence with, objection to, or waiver of the applicant's certification. No permit decision will be made until one of these actions occur. For activities within the coastal zone of New York State, the applicant's certification and accompanying information is available from the Consistency Coordinator, New York State Department of State, Division of Coastal Resources and Waterfront Revitalization, Coastal Zone Management Program, One Commerce Plaza, 99 Washington Avenue, Albany, New York 12231, Telephone (518) 474-6000. Comments regarding the applicant's certification, and copies of any letters to this office commenting upon this proposal, should be so addressed.

In addition to any required water quality certificate and coastal zone management program concurrence, the applicant has obtained or requested the following governmental authorization for the activity under consideration:

• New York State Department of Environmental Conservation

It is requested that you communicate the foregoing information concerning the activity to any persons known by you to be interested and who did not receive a copy of this notice. Please send all comments and questions concerning this application to lindsey.neuwirth@usace.army.mil.

In order for us to better serve you, please complete our Customer Service Survey located at https://www.nan.usace.army.mil/Missions/Regulatory/Customer-Survey/.

For more information on New York District Corps of Engineers programs, visit our website at http://www.nan.usace.army.mil.

FOR AND IN BEHALF OF Stephan A. Ryba Chief, Regulatory Branch

Enclosures

CENAN-OP-RE PUBLIC NOTICE NO. NAN-2023-00981

WORK DESCRIPTION

The applicant, Town of Hempstead, has requested Department of the Army authorization to conduct dredging, with ten-years maintenance with upland disposal. The project is located in Scow Creek, Town of Hempstead, Nassau County, New York.

The work would involve the following:

Dredge with ten-years maintenance, by hydraulic dredge, approximately 28,772 cubic yards (CY) of material from an approximately 296,270 square-foot area within a marina and extend to a depth of six feet below the plane of Mean Low Water (MLW). The dredged material will be deposited by hydraulic dredge directly to the Town of Hempstead's Alder Island dredge sediment storage area for dewatering and storage. There will be return flow to the water way via a discharge pipe from the dewatering location.

The applicant plans to conduct three (3) additional dredging events within the ten-year maintenance dredging period removing approximately 10,000 cubic yards of material per event from within the same dredging area with the same dewatering and disposal locations.

The applicant has stated that they have avoided, minimized, and mitigated for potential impacts proposed to the maximum extent practicable by limiting the dredged area to the minimum area required for safe and reasonable navigation. Any potential impacts would be temporary and would be offset by implementing best management practices including the use of a turbidity curtain around the dredge area to minimize turbidity.

The stated purpose of this project is to maintain safe navigable depths for vessel use in the waterway.

Figure 1: Site Location Map







Limits of Dredging

Source: New York State Ortho Imagery (2020)

Figure 5: Alder Island Dredge Sediment Storage AreaTown of Hempstead Scow Creek Maintenance Dredging Project
Hempstead Bay, Town of Hempstead, Nassau County, New York

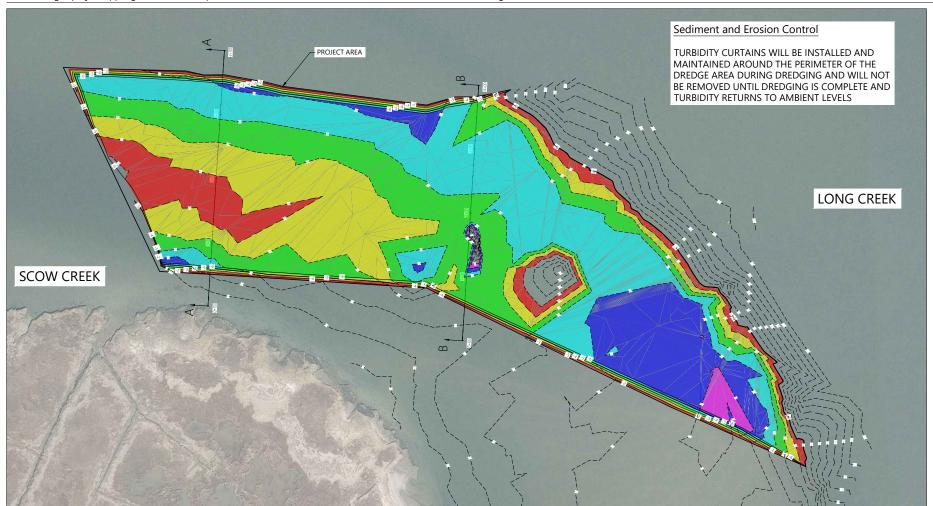


Alder Island

Source: Esri, Nassau County GIS

USACE FILE: NAN-2023-00981-ENE

\vhb.com\gbl\proj\Hauppauge\20695.00 Hempstead On-Call 2021\cad\ld\Planset\Scow Creek\Scow Creek - GD.dwg



NOTES:

SURVEY PERFORMED BY CASHIN ASSOCIATES, P.C. DATED SEPTEMBER 2023

MEAN LOW WATER (MLLW) ELEVATION = 0.00 MEAN HIGH WATER (MHW) ELEVATION = 4.33 SPRING HIGH TIDE (MHWS) ELEVATION = 4.66

- DREDGE DEPTH TO 6 FEET BELOW MLLW = -6.00
- DREDGE AREA = 296,270.2 SF (±6.80 ACRES)
- TOTAL DREDGE VOLUME = 28,772 CY
- A HYDRAULIC DREDGE WILL BE USED TO REMOVE ACCUMULATED SEDIMENTS FROM THE PROJECT AREA. SEDIMENTS WILL BE DEPOSITED DIRECTLY TO THE TOWN OF HEMPSTEAD'S ALDER ISLAND DREDGE SEDIMENT STORAGE AREA (LOCATED 0.25± -MILE TO THE SOUTH OF THE PROJECT AREA) FOR DEWATERING AND STORAGE.

Elevations Table					
NUMBER	MAXIMUM CUT DEPTH	MINIMUM CUT DEPTH	AREA (S.F.)	VOLUME (C.Y.)	COLOR
1	-6.00	-5.00	3822.39	34	
2	-5.00	-4.00	36639.08	704	
3	-4.00	-3.00	83612.48	3042	
4	-3.00	-2.00	71636.69	5904	
5	-2.00	-1.00	67255.20	8555	
6	-1.00	0.00	33304.34	10533	

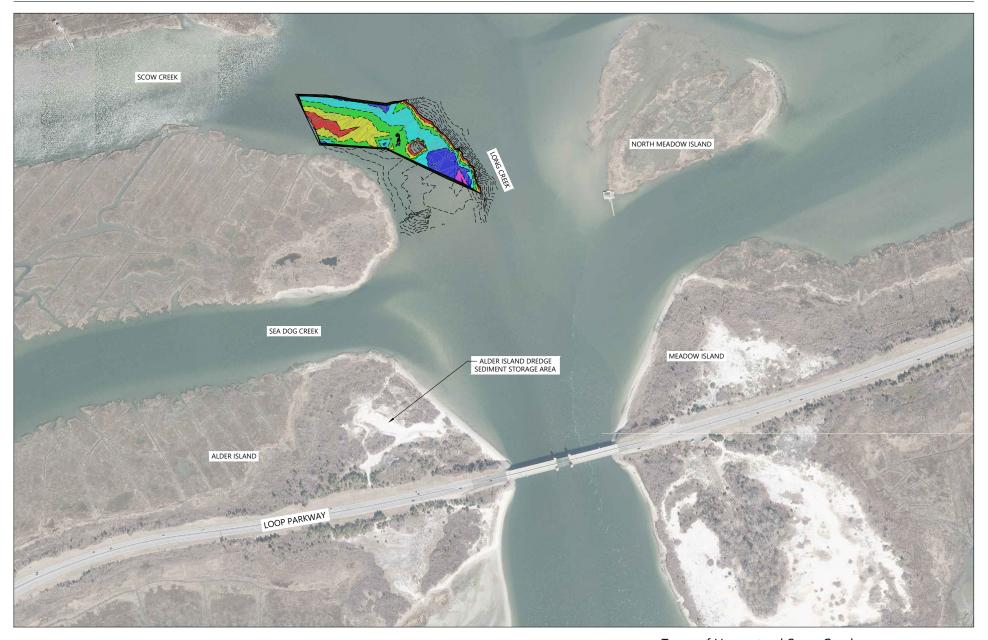


Town of Hempstead Scow Creek Maintenance Dredging Project Scow Creek Hempstead Bay, Town of Hempstead, Nassau County, New York

DWG.-2

PROPOSED DREDGING PLAN Page 3 of 5 December 05, 2023

USACE FILE: NAN-2023-00981-ENE





Town of Hempstead Scow Creek Maintenance Dredging Project Scow Creek Hempstead Bay, Town of Hempstead, Nassau County, New York



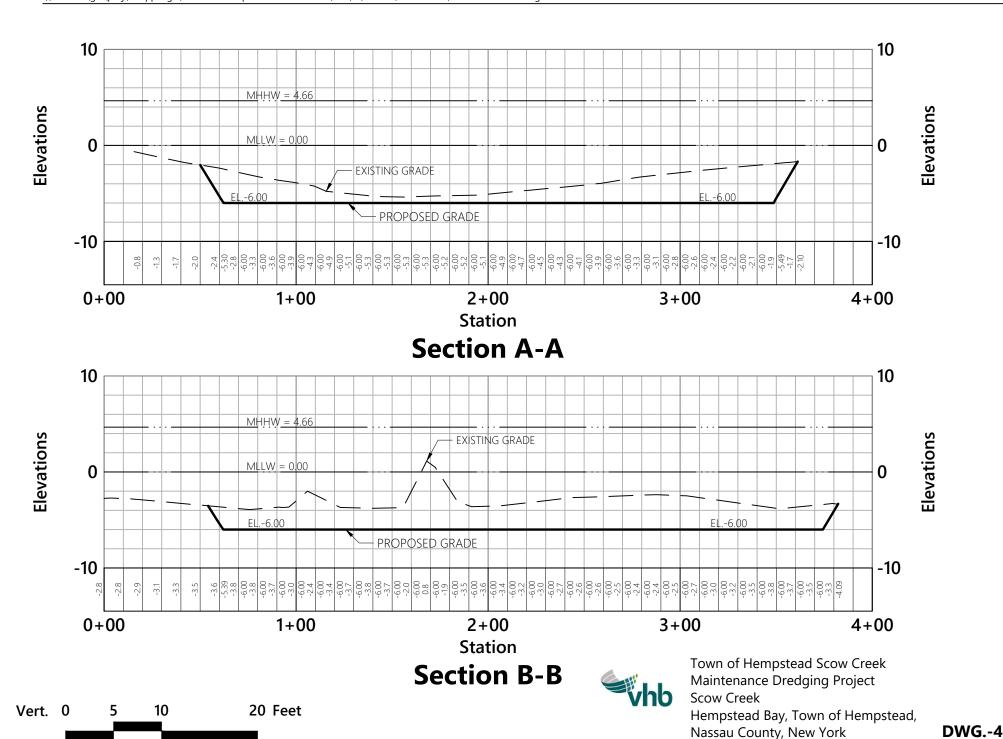
DREDGE MATERIAL DISPOSAL LOCATION

Horiz. 0

25

50

100 FT



Page 5 of 5 December 05, 2023

SECTIONS A-A AND B-B